

A NOTE USING THIS GUIDE... Locator keys identify sites on this map, heading NW from the confluence of the Miami River and Biscayne Bay. Locator keys are in one of the following four categories:

- HISTORIC SITES: Blue numbers
- **RIVER BRIDGES: Blue letters**
- **POINTS OF INTEREST: Green numbers**
- AREA BUSINESSES: Red numbers

MIAMI RIVER BRIDGE Bascule (B): Fixed (F)

Bascule (B); Fixed (F)
Brickell Bridge (B)A
Metro Mover Bridge (F)B
South Miami Avenue (B)C
Metrorail (F)D
S.W. 2nd Avenue (B)E
Interstate I-95 (3F)F
S.W. First Street (B)G
West Flagler Street (B)H
N.W. 5th Street (B)I
N.W. 12th Avenue (B)J
S.R. 836/Dolphin Expwy. (F)K
N.W. 17th Avenue (B)L
N.W. 22nd Avenue (B)M
N.W. 27th Avenue (B)N
N.W. South River Dr. (B)
Railroad (B)P

POINTS OF INTEREST

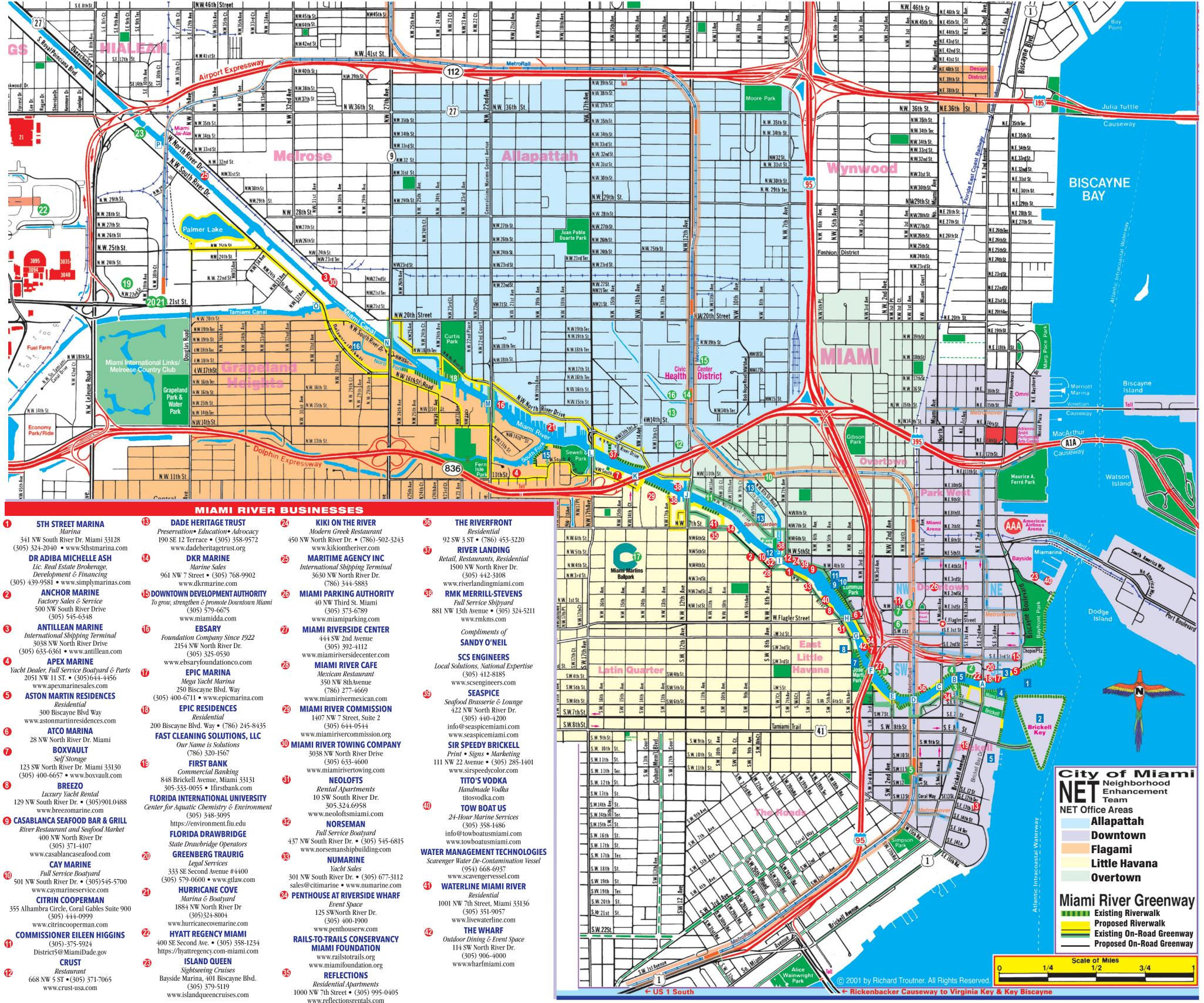
Beginning of Miami River Greenway. 1 James L. Knight Convention Center. 2 Metro-Mover "Fifth Street" Station . 3 Metro-Mover "Riverwalk" Station. . 4 Metro-Rail "Brickell" Station.....5 Miami-Dade Cultural Center 6 Stephen P. Clark

Government Center
Metro-Rail "Government Center"
Station
City of Miami Administration
Building9
Metro-Rail "Culmer" Station 10
Greenfield Garden 11
Miami-Dade Justice Building 12
University of Miami
Medical Center 13
Metro-Rail "Civic Center" Station 14

Jackson Memorial Hospital 1
Veterans Administration Hospital 1
Miami Marlins Ballpark1
Public Boat Ramp 18
Miami Intermodal Center19
Metro-Rail "Airport" Station 2
Tri-Rail Airport Station2
Miami International Airport 2
Salinity Dam 2

HISTORIC MARKER SITES

The Historic Miami River
Brickell Key
Royal Palm Hotel
Miami Circle
Brickell Park
Flagler Workers House
Jose Marti Park
River Inn Miami
Wagner Homestead
Fort Dallas10
Scottish Rite Temple 11
Point Park 12
Spring Garden 13
Hindu Temple 14
Coppinger's Village 15
Miami River Rapids 16



- www.reflectionsrentals.com



sion.com

(305) 324-6958

WWW.5thstmarina.com



2

moo.ebbimeim.www



If you would like to request support for an upcoming program or event for a **501(c)(3)** organization, please fill out a donation request form at *titosvodka.com/donation* to get started.



<u>moɔ.əni16mun.www</u>

www.citrincoopermai

www.astonmartinresidences.com AMResidencesMia

ASTON MARTIN RESIDENCES



KIVEK LANDING SHOPS AND RESIDENCES 1500 NW North River Dr. , Miami Florida

305.442.3108 · www.riverlandingmiami.com



SCOTTISH RITE TEMPLE.

Lummus Park Historic District. The City of Miami recently included this property within the designated Miami Scottish Rite Temple Association. The original and present owner is the

two-headed eagles and a ziggurat root.

Deco abstraction in elements such as

for combining classical detail with Art

Egyptian inspired temple is noteworthy

an important Miami firm. The Art Deco,

built by architects Kiehnel and Elliot,

bne bangisab sew gnibliud SSPF sidl

POINT PARK

tourists would take a paddlewheel boat the Miami River Greenway. Miami's first Garden Point Park is the newest park on between 1895-1915. Today, Spring and the second second attraction, occupied this location Alligator Joe's, an original tourist

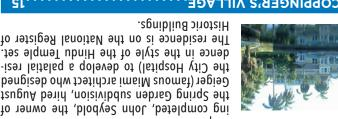
historic site from medium density (R3) residential to Parks and Recreation. trom the Royal Palm Hotel to Alligator Joe's. The City of Miami rezoned this

.7991 ni noissimmo) y ti) adt yd boodroddgian sirotsid a bafangisab and several doctors, lawyers and businessmen. Spring Garden was daughter Marjorie Stoneman Douglas, Miami baker John Seybold, dents included Miami Herald editor Frank Stoneman as well as his an eclectic collection of artists and professionals. Its early resi-Spring Garden was formed as a subdivision in 1919. It is home to

۶L..... HINDU TEMPLE ..

the Spring Garden subdivision, hired August ing completed, John Seybold, the owner of -mlit and Temple movie set was removed after the film-In 1919 "The Jungle Trail" motion picture was filmed in Spring Gar-

istoric Buildings.



COPPINGER'S VILLAGE.....

Seminoles. Henry, Jr. wrestled alligators with the Seminoles. to tourists to provide income, tood and medical attention for the encouraged to stay. More chickees were added and the area opened as a botanical showcase. Seminoles camping on the grounds were Flagler's Royal Palm Hotel. With his son, he developed the gardens a noted horticulturalist who came to Miami to plant the grounds of opened in 1917 on land bought in 1911 by Henry Coppinger, Sr. Tropical Gardens, Alligator Farm and Seminole Tribe Village. It s'reprinder's first commercial Seminole Tribe village was Coppinger's

FLAGLER WORKERS HOUSE.

MIAMI RIVER

GARDEN

ESTIATORIO

MEDITERRANEO

A MODERN GREEK RESTAURANT

INSPIRED BY THE MIAMI RIVER

450 NW North River Drive

786.502.3243

www.kikiontheriver.com

the Flagler Workers House a historic site in 1983. to Fort Dallas Park on the Miami River. The City Commission designated structure of its age, size and type in downtown Miami. It has been moved yino ett si gninismer end for roof. The one remaining is the only wernacular style "Royal Palm Cottage", was constructed in 1897 from now SE 1st and Street, between SE 1st and 2nd Avenues. This frame ongoing employment by constructing 30 similar houses along what is Palm Hotel and other developments. When the hotel was built, he offered Ievory Flagler arrived in the late 1800s to build the railroad, the Royal

JOSE MARTI PARK..

named after a Cuban Independence hero and poet. Cuba during the Mariel boat lift. The site became Jose Marti Park in 1984, location was known as "tent city", housing Cuban political refugees who fled other artifacts. Dozens of similar camps existed along the river. In 1980 the shards, shell tools, projectile points, Native American woman's grave and river fill dredged in the early 1900s. Excavations in 1982 recovered pottery The site was an Wative American camp, circa 400 A.D., preserved beneath

by the City Commission in 1987. the National Register of Historic Places and was designated a historic site historic Inn in the late 1980's. The active Historic Miami River Hotel is on The River Inn Miami was constructed in 1906. Sallye Jude, restored the

WAGNER HOMESTEAD.

s'imsiM bns llim sitnoot a babulani besteanon scontie mill and Miami's standing house. It was built by William Wagner, This pre-1858 structure is the county's oldest

-neo diff-bim to elqmexe belonide.boow The Dade County pine house is a hand-hewn, peg fastened and small wooden church, which burned down in 1892.

.4891 ni 93i2. designated the Wagner Homestead a historic tion and restoration. The City Commission preservation group who undertook relocadonation to the Dade Heritage Trust, a private Development in the 1920s prompted its tury shelters.

FORT DALLAS.

1849 California gold rush, the Army reopened "Fort Dallas" on the site in built from oolitic limestone quarried at that site. After English left for the plantation located on the north bank of the Miami River's mouth. It is Fort Dallas was built in 1844 as slave quarters in the William English

the community. By agreement with the to destroy the building in 1925 rallied house, post office and a tea room. A plan were a trading post, the County courtpriblind and to seen the building preparation for the 3rd Seminole War.

city, it was disassembled and re-built in Lummus Park.

A PUBLICATION OF THE MIAMI RIVER COMMISSIO PHOTO COURTESY: BREEZO

Miami **River** Map & Guide

Miami River Historic Sites

19th Annual

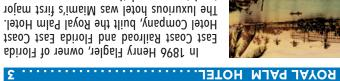
THE HISTORIC MIAMI RIVER

BRICKELL KEY tion, trading post, etc. were all located on the Miami River. from the river. Miami's first inhabitants (1500 B.C.), hotel, tourist attracbeteneme hold "networked to make the model which emanated "work" which emanated 1910 the Miami River was the City's main source of drinking water. The The Miami River was central to the birth of the City of Miami. Until

the project was the creation of drainage project. A portion of menced the State's Everglades ernor Napoleon B. Broward com--voð sbirolf nedw 9091 ni ebsm known as Claughton Island, was Brickell Key, previously



Hotel, surrounded by the publicly-accessible Miami River Greenway. tial buildings, retail, office space, and the five star Mandarin Oriental Claughton Island. Today the beautiful Brickell Key has several residendredged and used to fill portions of the river's shore, brickell point, and sels in the lower Miami River, so between 1912-1914 the sediment was there dropped. The sediment blocked entry of large commercial vesflow of water from the Everglades lasted three weeks, as the water levels svizzem s. S101 in beneqo lensJ imsiM and nahr. Wismi John and the Mismi canal opened in 1912, a massive




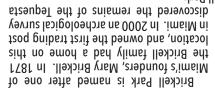
MIAMI CIRCLE. tourist accommodation.

south bank of the construction. The were planned for spriblind leitneb when two resisurvey of the site tory archeological -ebnem e privub bereverse was discovered during a manda-

. Niami River's mouth was a Tequesta Tribe village circa 750 B.C.

finished contatruction of the publicly-accessible riverwalk. rros ni bne lleweas s'atis ant to tnamaselqar batalqmos ytirottuA tnam Water Management District, City of Miami and the Downtown Develop-The State of Florida, Florida Inland Navigation District, South Florida







Tribe burial ground in Brickell Park.